
MAJOR PROJECT UPDATE

This project is being completed as part of KUB's Century II infrastructure improvement and replacement programs.



PROJECT TITLE: Sequoyah Hills Utility Projects

UPDATE ISSUE DATE: February 26, 2021

Please see corresponding maps for work zones referenced below.

UPDATE:

Sequoyah Square/Taliluna Avenue Natural Gas Main Replacement - KUB Underground Construction pipeline installation crews have completed installation of approximately 1,400 linear feet of new 2-inch plastic natural gas main in the north and south areas of the Sequoyah Square complex at 3636 Taliluna Avenue. Minimal work remains to tie-over service lines at existing meters and disconnect and condemn the old steel main. Remaining work will be performed as warmer weather returns this spring. Contact KUB Customer Support at (865) 558-2330 if you have questions about the remaining work on this project. This will be the final update posted for this natural gas project.

Sequoyah Hills Phase 3 Wastewater Rehabilitation Status Update -

Traffic Impacts [March 1-5] – KUB contract crews will temporarily close the section of Cherokee Boulevard between Kingston Pike and Cheowa Circle from 7 a.m. – 6 p.m. daily, Monday, March 1 through Friday, March 5, as work is performed on wastewater collection system in the area. The turn lane of Kingston Pike to Cherokee Boulevard will also be closed during this time, and through traffic will be detoured to Scenic Drive. Local traffic access will be maintained, and flaggers will be on site to assist with traffic control. The roadway will reopen to normal traffic flow outside of work hours.

Additional Phase 3 area traffic impacts for week of March 1-5:

- Intermittent road closures
 - o North and south intersections of Bluff Drive and Cherokee Boulevard o Kenilworth Drive between Scenic Drive and Oakhurst Drive
- Intermittent lane closures as needed during work hours:
 - o Woodland Court (access for local residents will be maintained)
- Wastewater rehabilitation in off-road easements
 - o Easement between Cheowa Circle and Cherokee Boulevard
 - o Easement off of Glenfield Drive

[continued]

Find these updates and more on Nextdoor.

Connect and learn more.








MAJOR PROJECT UPDATE

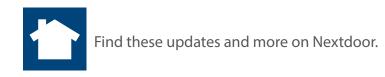
This project is being completed as part of KUB's Century II infrastructure improvement and replacement programs.



- o Easement between Cherokee Boulevard and Lakeview Drive
- o Easement between Dellwood Drive and Scenic Drive
- o Easement between Kenilworth Drive and Woodland Drive
- o Easement between Woodland Court and Kenesaw Avenue
- o Easement between Talahi Drive and Iskagna Drive

Sequoyah Greenway will remain open along Cherokee Boulevard. Trail users should stay on gravel path.

See attached map showing active work zones for the week of March 1-5.



Connect and learn more.





@knoxvilleutilitiesboard

